

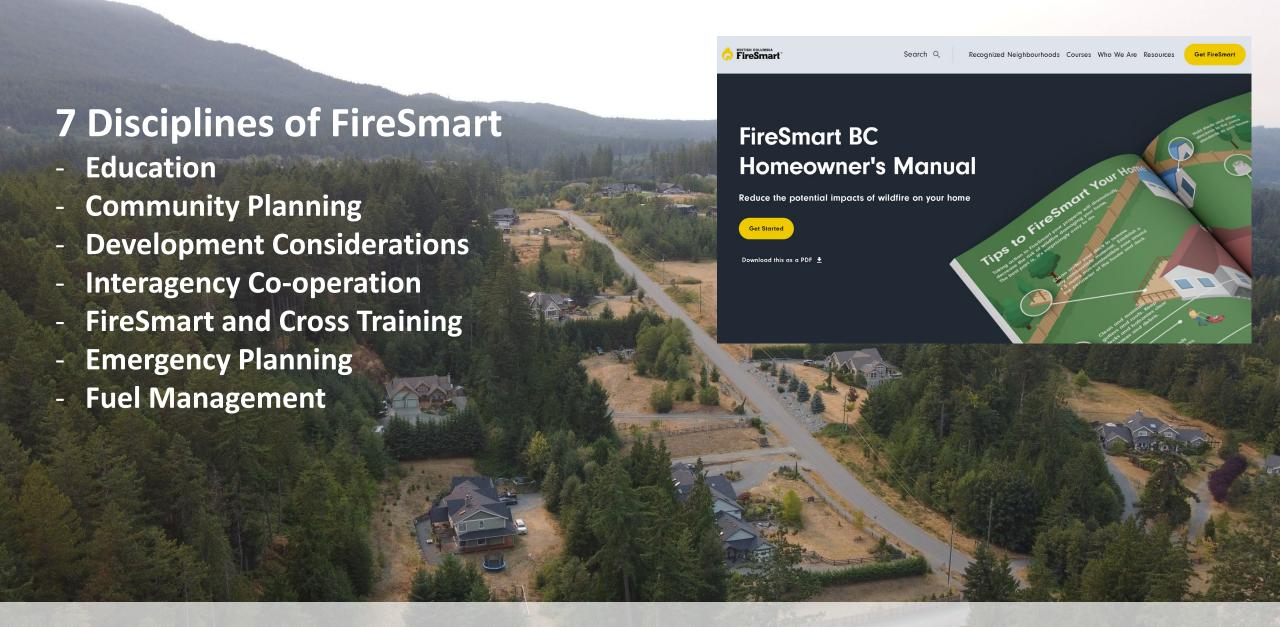
Regional District of Nanaimo Community Wildfire Resiliency Plans

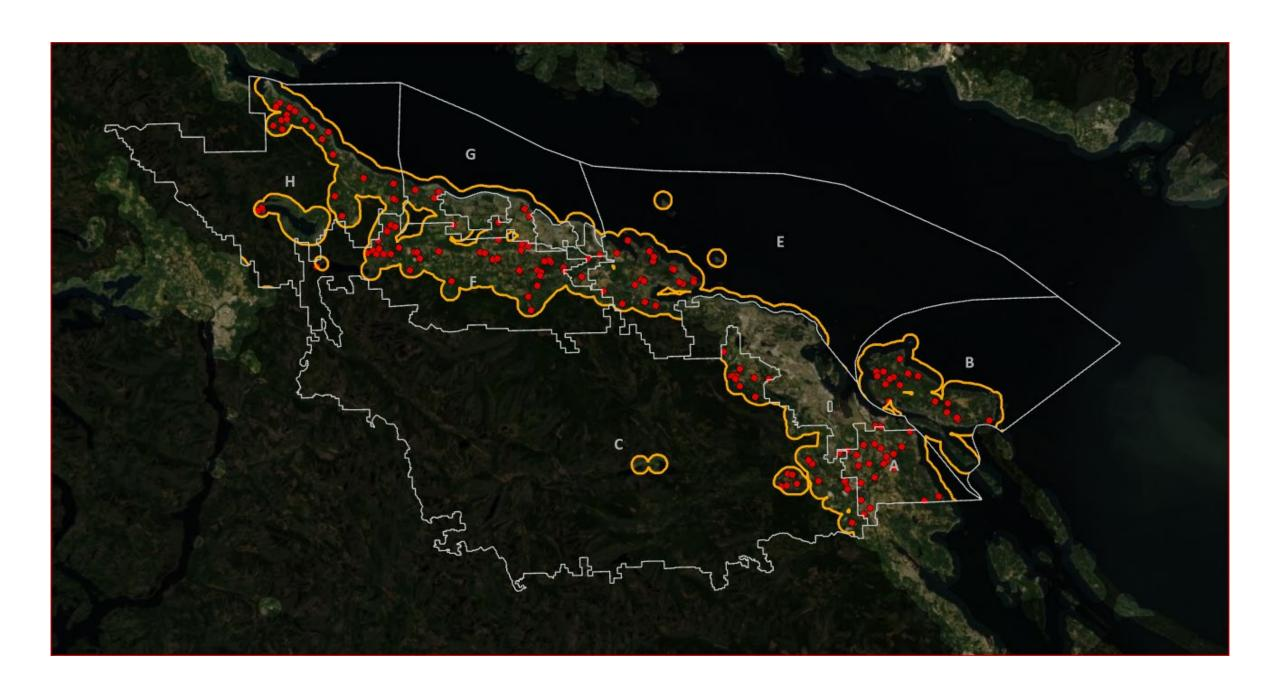
Presentation to RDN Electoral Areas Services Committee

Matt Shields, Forester Diamond Head Consulting Ltd.

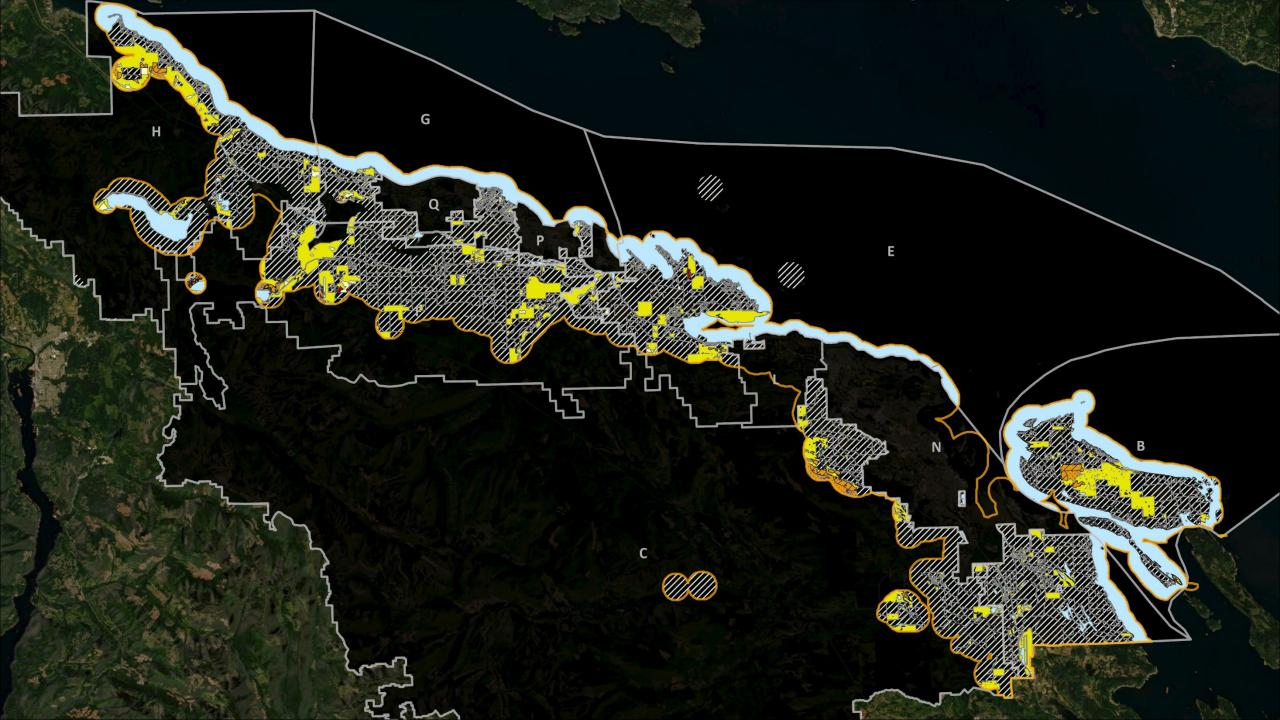
Image: Meadowood, Electoral Area F











Three Key Findings

- 1. Moderate Risk is typical throughout the RDN

 Moderate risk means people live in communities where wildfire can occur during a typical year, even
 - though fires of the highest severity may be unlikely. High risk is present in some locations.
- 2. Private land severely fragments the forest landscape, making it difficult to gain a complete picture of the risk environment.
 - The types of forests found in the region are likely to support moderate high wildfire behavior.
- 3. Areas of higher risk are associated with steep slopes or denser conifer fuel types.

 Terrain and access issues reduce the feasibility of comprehensive fuel management.



The CWRP is a tool for building a FireSmart community
(Bowser, Electoral Area H)

Action Plan Highlights

Education: Hire a FireSmart Coordinator to implement the RDN's wildfire resiliency initiatives.

Community Planning: Establish a policy to assess wildfire threat levels on RDN property and leased lands, particularly during the acquisition process.





FireSmart Training and Cross-Training: As staff are added to Emergency Services, enrol members in fundable ICS-100 and LFR courses.

Emergency Planning: Establish seasonal "preparedness levels" based on the provincial fire danger rating to allocate resources within Emergency Services during periods of high fire risk.



Questions

